SUCCESSES IN 2022!

DOT

LOGIN

ENTER MY CODE

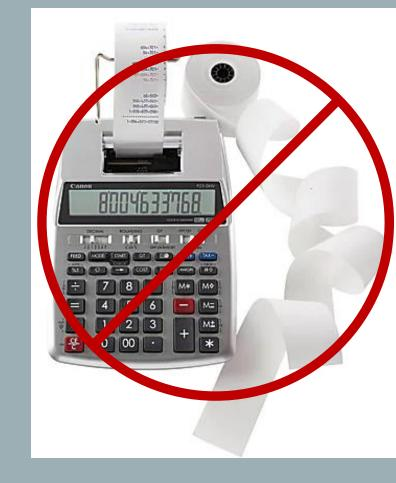
Contact Us

0

<

HE

12:47 - 48*



- Instituted a specification that all hot mix tickets must be provided electronically.
- Still working on implementing concrete tickets . New pilots in the works!



12:50	® ® ∎ ¶ \$4*		9934 B
← ►	Greek	7/3064	
Transport Hist In Transit	ory	Ticke 04/29/2022 08:3	t: # 73069 7 AM EDT
Ticket	Audit Log	Test Results	Photos
Hide raw tic	ket data		^
Supplier		Christina	Materials
Plant		CHRISTIANA M	ATERIALS
Customer Nam	e		ADEL
Contract #		T2	01012001
Job			SR. 299
Job #		Т2	01012001
Hauler		ADEL CONS	TRUCTION
Truck			ADE252
Max GVW			N/A
Product			139B3
Product Descri	ption	CHR 139 19MM 76-	22 AC 4.3
Product Code		401016 0	OR 401816
Load			2
Daily Total			43.65
Weighmaster			N/A
Gross			36.41
🥑 Mark	delivered	More action	s >
<	(

Ticket Packages

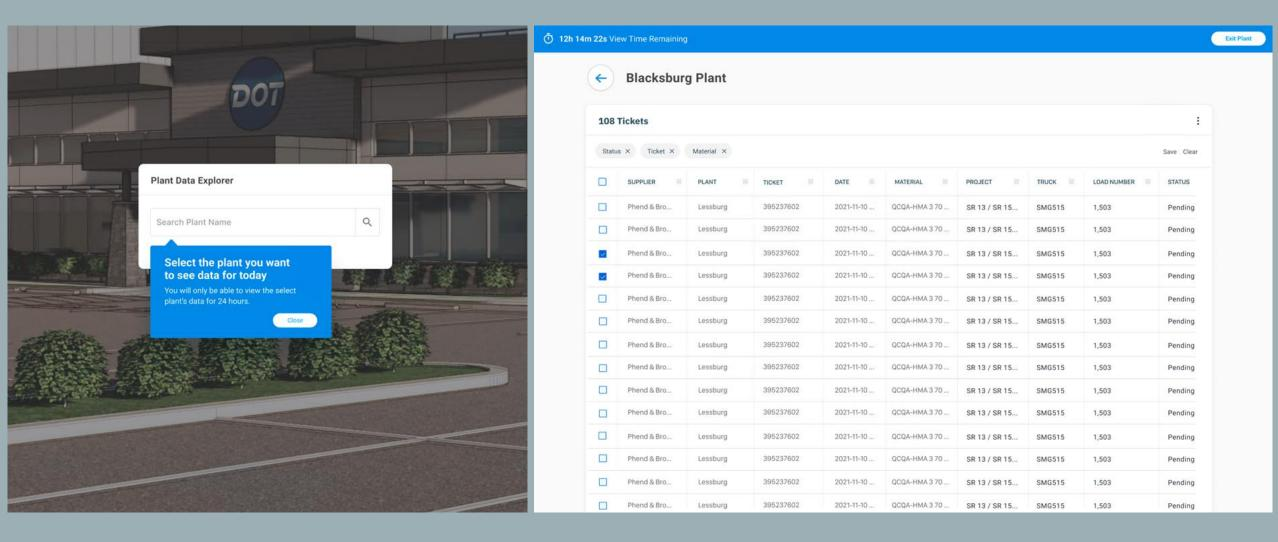
Ticket Package	e-Tickets	Summary Pay Items
----------------	-----------	-------------------

温田・日・日・日間

No. 🗸	Û	@	Mater Type	Pay/S	Туре	Short Desc	Ticket Pay Item Name	Quantity
004			Hot Mix	Payment	Bid Pay Items	401500-01-0001	HOT MIX HOT LAID BIT	258.54
003			Hot Mix	Payment	Non-bid Pay Items	000002-01-0001	Additional Landscape	22.16
002			Hot Mix	Payment	Bid Pay Items	202505-00-0001	Crack Gauges	11.06
001			Hot Mix	Source	Bid Pay Items	401500-01-0001	HOT MIX HOT LAID BIT	18.63

Attachments	Linked R
🔘 Non-bid P	ay Items
1	

≡ •



SUCCESSES IN 2022: ROUTE 24



SUCCESSES IN 2022: ROUTE 24

	FUNCTIONAL CLASS: MAJOR COLLEC	TOR
2	TYPE OF CONSTRUCTION: SAFETY	
HS	A.A.D.T. CURRENT: 17799	YEAR: 2011
	A.A.D.T. PROJECTED: 24000	YEAR: 2041

A	FUNCTIONAL CLASS: MAJOR COLLEC	CTOR	
2 J	TYPE OF CONSTRUCTION: INTERSEC	CTION IMPR	OVEMENT
S.R. ANG	A.A.D.T. CURRENT: 19868	YE AR:	2017
3	A.A.D.T. PROJECTED: 24000	YE AR:	2041

FUNCTIONAL CLASS: MAJOR CO	DLLECTOR
TYPE OF CONSTRUCTION: SAFET	Y/OPERATIONAL
A.A.D.T. CURRENT: 19285	YEAR: 2015
A.A.D.T. PROJECTED: 28500	YEAR: 2040

JOHN J. WILLIAMS HWY (SR 24)							
FUNCTIONAL CLASS: MAJOR CO	FUNCTIONAL CLASS: MAJOR COLLECTOR						
TYPE OF CONSTRUCTION: SAFET	TYPE OF CONSTRUCTION: SAFETY/OPERATIONAL						
A.A.D.T. CURRENT: 19590	YEAR: 2016						
A.A.D.T. PROJECTED: 33300	YEAR: 2040						
PLANTATION/WARRINGTON RD							
	OLLECTOR						
FUNCTIONAL CLASS: MAJOR CO	OLLECTOR Y/OPERATIONAL						
FUNCTIONAL CLASS: MAJOR CO							

	SR 24 Area Projects and Impact	ts - October 20	20	
ID#	Project	Estimated Construction Start	Estimated Construction Completion	Gardon Pond Belitavn
1	SR 24, Mulberry Knoll to SR 1 (T200411209)	Ongoing	2022	
2	SR 24, Love Creek to Mulberry Knoll	Summer 2021	Spring 2022	Arabian Acres Aspen
3	HSIP SR 24 at Camp Arrow Head Road Intersection Improvements (T201200902) HSIP SR 24 at Robinsonville Rd/Angola Rd	Spring 2021	Spring 2022	Barbeson 11 12 1 Henlopen Acres
	Intersection Improvements (T201200902)			Tanger Outlet Rehobath Beach Beach
4	HSIP SR 24 at SR 5 / SR 23 Intersection Improvements (T201200903)	Spring 2021	Fall 2022	The second secon
5	HSIP SR 24 at Bay Farm Road Intersection Improvements (T200711201) HSIP SR 24 at Mount Joy Road Intersection Improvements (T200711201)	Spring 2021	2023	Andersons Corner 3 27 A
6A	Plantation Road Improvements, Robinsonville Road to US 9 (Phase 1) (T201111201)	Winter 2021-2022	2023	
6B	Plantation Road Improvements, SR 24 to Robinsonville Road (Phase 2) (T201111201)	TBD	TBD	Hollyville
7	BR 3-708P on Old SR 24 over Love Creek	Summer 2018	Spring 2019	
8	Mt. Joy Road - Pavement & Rehabilitation, Sussex IV, 2017 (T201706304)	Summer 2018	Summer 2019	Zgar (2) (2) (2) (2) (2) (2) (2) (2) (2) (2)
9	SR 1 Forgotten Mile - Pavement & Rehabilitation, Sussex I, 2017 (T201706301)	Fall 2018	Spring 2019	
10	SR 30 (Gravel Hill Rd) - Pavement & Rehabilitation, 2018 (T201606301)	Summer 2019	Fall 2019	
11	Robinsonville Road - Force Main, Kendale Road to Plantation Road	Spring 2019		
12	Cedar Grove Road	Spring 2019		
13	Beaver Dam Road Patching	2019		State P
14	SR 24 @ SR 30 Patching	2019		
15	Cool Spring Road at Forest Road Realignment	Spring 2019		
16	SR 24 Rail Crossing Replacements in Millsboro (516301Y & 516302F) (T201500514)	October 2020	October 2020	Oak Orchard
17	US 113 @ SR 24 Wawa Construction	Fall 2019	Spring 2020	Holts Landing
18	BR 3-150 N&S on SR 1 over Lewes-Rehoboth Canal (T201407602)	Winter 2019-2020	Spring 2020	FOREVER 24
19	Burtons Pond Dam Improvements (T201807302)	2022	2023	
20	North Millsboro Bypass, US 113 to SR 24 (T201912701)	Fall 2023	Fall 2026	
21	BR 3-507 on US 113 over Iron Branch (T201307301)	October 2019	December 2019	

SUCCESSES IN 2022: ROUTE 24

Ver-Mac JamLogic 3 114.4 https://sur1.jag

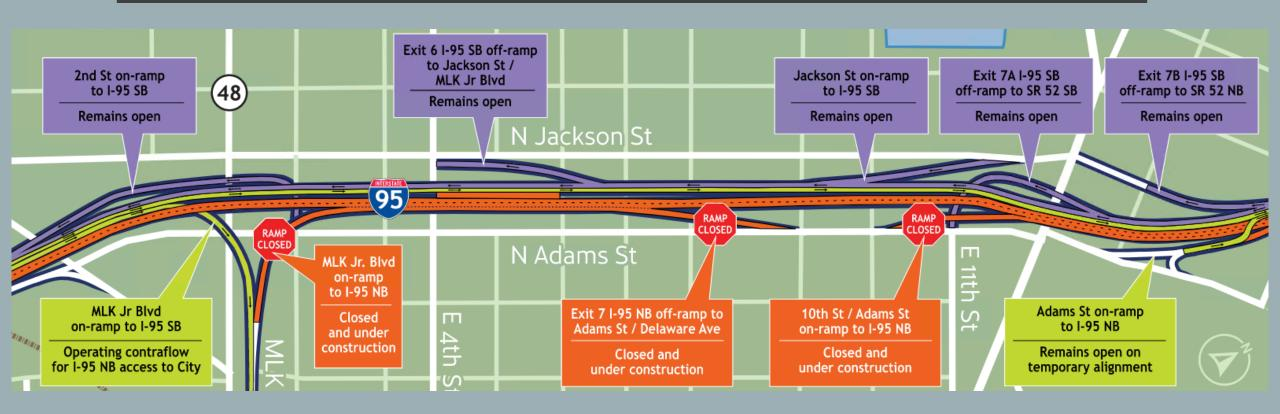




Ver-Mac JamLogic 3.114.4 https://svr1.jamlogic.com/							- 0 ×
ile Edit View Tools Options Windows ?		ni 679					
		Z WY	🛯 🖗 õ 🏀 🖪 🚾 💿 🛞 O 🐛 🛛				
◈嶺嶺⋞┆┟┟╞┿╝╝		7 E1					
Folders 👻 🖣 🗙	Device List					- 1	× Map → ₹ ×
⊿ 0-SWZ - DE - SR 24 SWZ (2021) RS (5/41)	_ Туре	Statu:	Name	Value	Voltage	image Road R	[+] - ▼ Center on select ▼ Cluster GoogleMap
≥ JSON (2/20)	4.		PVMS 01 SB US 113 (S of SR 18/404) MB0009	ON SR 24 TO SR 12	12.62 V	US-113	Milton Lewes
			PVMS 02 SB US 113 (N of Houston St-Millsboro) mb1860	ROADWORK	12.74 V	US-113	ate Forest Harbeson
	4		≅ 0 ●	ON SR 24 TO SR 2			Georgetown 30 Contraction Beach Dewey Beach
		_	PVMS 03 NB US 113 (N of 1st St-Millsboro) MB1700	ROADWORK	12.66 V	US-113	Wood Branch
	4. 4.		<u>₹</u> C 2	ON SR 24			+2
			PVMS 04 NB US 113 (S of SR 26) MB 1453	TO SR 12 ROADWORK	12.82 V	US-113	113 Long Neck
	-4-94-12		IO 🔮	ON SR 24			
	ds.		PVMS 05 SB SR 24 (W of Herbert Ln) MB1246	LŐNĞŃEĆK	12.62 V	SR 24	30 D poro 26 Bathered
	Line	\frown	RO 🔮	6 MILES 12 MIN2			Frankford (20) 17
	A 1	_	PVMS 06 SB Mt Joy Rd (N of Cordrey Rd) MB 1580	LONGNECK	12.84 V	Mount Joy Rd	©2022 Google - Map data ©2022 Tele Atlas, Imagery ©2022 TerraMetrics
Task List 👻 🗸 🐺 🗙	4		<u>₹0</u>	VIA SR 24E2			Properties - 🖛 🛪
	- A		PVMS 07 NB Oak Orchard Rd (N of Driftwood Blvd) MB2540	LONGNECK	12.68 V	Oak Orchard Rd	I <no name=""></no>
	-Laiker	☯	10 S	UIA SR 24F2			
	A.		PVMS 08 SB SR 5 (N of Hollymount Rd) MB0209	ROAD	12.66 V	SR-5	
			<u>₹0</u>	WORK			
	45		PVMS 09 NB Long Neck Rd (N of Julias Ln) 1.0 Mile Off SR 24	ROAD	12.57 V	Long Neck Rd	
	4		<u>₽</u> 0 ₽				
			PVMS 10 EB SR 24 (W of Dorman Rd) MB0218	SR 24 ROADWORK	12.74 V	SR-24	
	-Sugar			NEXT 4 M2			
	A.		PVMS 11 WB SR 24 (E of Mariners Way) MB 1454	SR24 ROADWORK	12.84 V	SR-24	
			PVMS 12 WB SR 24 (@ Fire Station 3) MB1900	NEXT 4M2 SR24	12.66 V	SR 24	•
					12.00 V	SK 24	
						English (United St	ates) 0-SWZ - DE - SR 24 SWZ (2021) RS 10:41 PM (-04:00)

- Smart work zone implemented.
- Stand along contract integrating each project.
- Real-time traveler information.





Phase I

- Shift NB I-95 to SB I-95 in a contraflow pattern to reconstruct all of NB I-95 and rehab all bridges.
- The traffic shift will take 2 weeks to implement.

January 2021 Sa MoTuWeTh Fr 5a 1 2 3 4 5 6 7 8 9 10 11 12 13 14 15 16 17 16 19 20 21 22 23 24 25 26 27 28 29 30 24	FEBRUARY 2021									
Sunday	Monday	Tuesday	Wednesday	Thursday	Friday	Saturday				
	1	2	3	4	5	6				
7	8	9	10	11	12	13				
14	15	16	17	18	19	20				
21	22	23	24	25	26	27				
28	March I. First day of work!					70alendar.com/en/				



Phase 2

- Shift NB I-95 and SB I-95 to the NB I-95 side in a contraflow pattern to reconstruct all of SB I-95 and rehab all bridges.
- The traffic shift will take approximately 2 weeks to implement.

December 2021

Sunday	Monday	Tuesday	Wednesday	Thursday	Friday	Saturday
			1	2	3	4
5	6	7	8	9	10	11
12	13	14	15	16	17	18
19	20	21	22	23	24	25
26	27	28	29	30	31	