
STATE OF DELAWARE

BR 1-299 ON SR 71, RED LION ROAD OVER RED LION CREEK [Project No. 22-074-06]

PROJECT SCOPE/DESCRIPTION: Bridge 1-299 on SR 71, Red Lion Road is located in the Red Lion area. Work to this bridge includes replacement of the top slab of the structure, installation of safety improvement measures, placement of scour protection and increased hydraulic capacity to meet the design for future possible storms (50 year).

PROJECT JUSTIFICATION: The bridge is in need of repair to maintain its structural capacity and is currently ranked 155th out of 1,399 on the department's bridge deficiency list (via the bridge management program).



New Castle

Road System – Bridges Preservation 15 12





BR 1-299 ON SR 71, RED LION ROAD OVER RED LION CREEK (CONTINUED)



Bridge 1-299



BR 1-299 ON SR 71, RED LION ROAD OVER RED LION CREEK (CONTINUED)

Project	Funding Type	Original Estimate	Current Estimate	Authorization	Committed as of 12/31/04	Expended as of 12/31/04	Committed Unexpended as of 12/31/04	Authorization Available
BR 1-299 on SR 71, Red Lion Road over Red Lion Creek		\$ 424.9						
Prior Years	State			\$ 547.7	\$ 547.7	\$ 386.7	\$ 161.0	\$ 0.0
	Federal			\$ 0.0	\$ 0.0	\$ 0.0	\$ 0.0	\$ 0.0
	Other			\$ 250.0	\$ 250.0	\$ 241.0	\$ 9.0	\$ 0.0
FY 2005	State		\$ 797.7	\$ 0.0	\$ 0.0	\$ 0.0	\$ 0.0	\$ 0.0
	Federal			\$ 0.0	\$ 0.0	\$ 0.0	\$ 0.0	
	Other			\$ 0.0	\$ 0.0	\$ 0.0	\$ 0.0	
FY 2006 Request	State							
	Federal							
	Other							
FY 2007 Projected	State							
	Federal							
	Other							
FY 2008 Projected	State							
112000110j0000	Federal							
	Other							
EV 2000 2011 B 1 / 1	St. 1							
FY 2009-2011 Projected	State Federal							
	Other							
Total Projected	State			\$ 547.7	\$ 547.7			\$ 0.0
	Federal			\$ 0.0	\$ 0.0			\$ 0.0
	Other			\$ 250.0	\$ 250.0			\$ 0.0
Total All Funds		\$ 424.9	\$ 797.7	\$ 797.7	\$ 797.7	\$ 627.7	\$ 169.9	\$ 0.0

BR 1-299 ON SR 71, RED LION ROAD OVER RED LION CREEK (CONTINUED)

PROJECT TIMELINE INFORMATION

Project #	Description	Phase	Funding Schedule	Current Estimate	Prior Years	FY 2005	FY 2006	FY 2007	FY 2008	FY 2009 -2011
22-074-06	BR 1-299 on SR 71, Red Lion Road over Red Lion Creek	PE	100% ST	\$ 72.0	\$ 72.0	\$ 0.0	\$ 0.0	\$ 0.0	\$ 0.0	\$ 0.0
		RW	100% ST	13.5	13.5	0.0	0.0	0.0	0.0	0.0
		С	100% ST	462.2	462.2	0.0	0.0	0.0	0.0	0.0
		С	100% COUNTY	250.0	250.0	0.0	0.0	0.0	0.0	0.0
	Total All Funds			\$ 797.7	\$ 797.7	\$ 0.0	\$ 0.0	\$ 0.0	\$ 0.0	\$ 0.0

STATE OF DELAWARE

BR 1-307 ON SR 9, RIVER ROAD OVER GETTY PIPE LINE AND BR 1-311 ON SR 72, WRANGLE HILL ROAD OVER DRAGON RUN CREEK [*Project No. 22-071-04*]

PROJECT SCOPE/DESCRIPTION: Bridges 1-307 and 1-311 are located in the Delaware City area. Work to Bridge 1-307 on SR 9, River Road includes replacement of the existing bridge with a prestressed voided slab bridge, safety improvements and minimal approach work. Improvements to Bridge 1-311 on SR 72, Wrangle Hill Road include replacement of the existing culvert with a reinforced concrete culvert, safety improvements, installation of scour protection and minor roadway approach work. This project was awarded for construction in December 2003. Construction should begin in summer 2004.

PROJECT JUSTIFICATION: Bridge 1-307 and Bridge 1-311 are closely located and in need of repair to maintain structural capacity. Bridge 1-307 is currently ranked 134th and Bridge 1-311 is currently ranked 120th out of 1,399 on the department's bridge deficiency list (via the bridge management program).



County: Municipality: Funding Program: Functional Category: Representative District: Senatorial District: New Castle

Road System – Bridges Preservation 9, 15 12, 14



BR 1-307 ON SR 9, RIVER ROAD OVER GETTY PIPE LINE AND BR 1-311 ON SR 72, WRANGLE HILL ROAD OVER DRAGON RUN CREEK (CONTINUED)

Bridge 1-307



Bridge 1-311

BR 1-307 ON SR 9, RIVER ROAD OVER GETTY PIPE LINE AND BR 1-311 ON SR 72, WRANGLE HILL ROAD OVER DRAGON RUN CREEK (CONTINUED)

Project	Funding Type	Original Estimate	Current Estimate	Authorization	Committed as of 12/31/04	Expended as of 12/31/04	Committed Unexpended as of 12/31/04	Authorization Available
BR 1-307 on SR 9, River Road over Getty Pipe Line and BR 1-311 on SR 72,								
Wrangle Hill Road over Dragon Run Creek		\$ 1,195.6						
Wrunger Hin Road over Dragon Run Creek		\$ 1,155.0						
Prior Years	State			\$ 486.3	\$ 486.3	\$ 353.3	\$ 133.0	\$ 0.0
	Federal			\$ 901.6	\$ 310.2	\$ 217.4	\$ 92.8	\$ 591.4
	Other			\$ 0.0	\$ 0.0	\$ 0.0	\$ 0.0	\$ 0.0
FY 2005	State		\$ 1,387.9	\$ 0.0	\$ 0.0	\$ 0.0	\$ 0.0	\$ 0.0
F1 2003	Federal		\$ 1,567.7	\$ 0.0	\$ 0.0	\$ 0.0	\$ 0.0	\$ 591.4
	Other			\$ 0.0 \$ 0.0	\$ 0.0	\$ 0.0	\$ 0.0	\$ 0.0
	Other			3 0.0	\$ 0.0	\$ 0.0	\$ 0.0	9 0.0
FY 2006 Request	State							
	Federal							
	Other							
FY 2007 Projected	State							
r 1 2007 110jetteu	Federal							
	Other							
	Other							
FY 2008 Projected	State							
	Federal							
	Other							
FY 2009-2011 Projected	State							
FT 2007-2011 110 Jetted	Federal							
	Other							
Total Projected	State			\$ 486.3	\$ 486.3			\$ 0.0
	Federal			\$ 901.6	\$ 310.2			\$ 591.4
	Other			\$ 0.0	\$ 0.0			\$ 0.0
Total All Funds		\$ 1,195.6	\$ 1,387.9	\$ 1,387.9	\$ 796.5	\$ 570.7	\$ 225.9	\$ 591.4

BR 1-307 ON SR 9, RIVER ROAD OVER GETTY PIPE LINE AND BR 1-311 ON SR 72, WRANGLE HILL ROAD OVER DRAGON RUN CREEK (CONTINUED)

PROJECT TIMELINE INFORMATION


Project #	Description	Phase	Funding Schedule	Current Estimate	Prior Years	FY 2005	FY 2006	FY 2007	FY 2008	FY 2009 -2011
22-071-04	BR 1-307 on SR 9, River Road over Getty Pipe Line and 1-311 on SR 72, Wrangle Hill Road over Dragon Run Creek	PE	80% FHWA	\$ 127.0	\$ 127.0	\$ 0.0	\$ 0.0	\$ 0.0	\$ 0.0	\$ 0.0
	ž ž	RW	100% ST	260.9	260.9	0.0	0.0	0.0	0.0	0.0
		С	80% FHWA	1,000.0	1,000.0	0.0	0.0	0.0	0.0	0.0
	Total All Funds			\$ 1,387.9	\$ 1,387.9	\$ 0.0	\$ 0.0	\$ 0.0	\$ 0.0	\$ 0.0

BR 1-346 ON N408, OLD COOCH'S BRIDGE ROAD OVER TRIBUTARY OF THE UPPER REACHES OF CHRISTINA RIVER [Project No. 22-071-02]

PROJECT SCOPE/DESCRIPTION: Bridge 1-346 on N408, Old Cooch's Bridge Road is located in the Cooch's Bridge historic district. The design will be sensitive to the aesthetics required for the area. Work will include replacement of the existing bridge with a simulated arch rigid frame, stream bank stabilization to protect the roadway from eroding, placement of scour protection and minimal roadway approach work.

PROJECT JUSTIFICATION: The bridge is in need of repair to maintain its structural capacity and is currently ranked 133rd out of 1,399 on the department's bridge deficiency list (via the bridge management program).


County: Municipality: Funding Program: Functional Category: Representative District: Senatorial District:





New Castle

Bridge 1-346



BR 1-346 ON N408, OLD COOCH'S BRIDGE ROAD OVER TRIBUTARY OF THE UPPER REACHES OF CHRISTINA RIVER (CONTINUED)

Project	Funding Type	Original Estimate	Current Estimate	Authorization	Committed as of 12/31/04	Expended as of 12/31/04	Committed Unexpended as of 12/31/04	Authorization Available
BR 1-346 on N408, Old Cooch's Bridge Road								
over Tributary of the Upper Reaches of Christina River		\$ 1,096.8						
Christina River		\$ 1,090.8						
Prior Years	State			\$ 1,096.8	\$ 555.0	\$ 319.2	\$ 235.8	\$ 541.8
	Federal			\$ 0.0	\$ 0.0	\$ 0.0	\$ 0.0	\$ 0.0
	Other			\$ 0.0	\$ 0.0	\$ 0.0	\$ 0.0	\$ 0.0
FY 2005	State		\$ 1,096.8	\$ 0.0	\$ 0.0	\$ 0.0	\$ 0.0	\$ 541.8
1 1 2005	Federal		\$ 1,070.0	\$ 0.0	\$ 0.0	\$ 0.0	\$ 0.0	\$ 0.0
	Other			\$ 0.0	\$ 0.0	\$ 0.0	\$ 0.0	\$ 0.0
FY 2006 Request	State							
	Federal							
	Other							
FY 2007 Projected	State							
· · · · · · · · · · · · · · · · · · ·	Federal							
	Other							
FY 2008 Projected	State							
	Federal							
	Other							
FY 2009-2011 Projected	State							
	Federal							
	Other							
Total Projected	State			\$ 1,096.8	\$ 555.0			\$ 541.8
	Federal			\$ 0.0	\$ 0.0			\$ 0.0
	Other			\$ 0.0	\$ 0.0			\$ 0.0
Total All Funds		\$ 1,096.8	\$ 1,096.8	\$ 1,096.8	\$ 555.0	\$ 319.2	\$ 235.8	\$ 541.8

BR 1-346 ON N408, OLD COOCH'S BRIDGE ROAD OVER TRIBUTARY OF THE UPPER REACHES OF CHRISTINA RIVER (CONTINUED)

Project #	Description	Phase	Funding Schedule	Current Estimate	Prior Years	FY 2005	FY 2006	FY 2007	FY 2008	FY 2009 -2011
22-071-02	BR 1-346 on N408, Old Cooch's Bridge Road over Tributary of the Upper Reaches of Christina River	PE	100% ST	\$ 573.2	\$ 573.2	\$ 0.0	\$ 0.0	\$ 0.0	\$ 0.0	\$ 0.0
		RW	100% ST	25.3	25.3	0.0	0.0	0.0	0.0	0.0
		С	100% ST	498.3	498.3	0.0	0.0	0.0	0.0	0.0
	Total All Funds			\$ 1,096.8	\$ 1,096.8	\$ 0.0	\$ 0.0	\$ 0.0	\$ 0.0	\$ 0.0