Department of Transportation

COT Meeting December 16, 2019

AGENDA

- Approval of the Agenda
- > Approval of the Previous Meeting Minutes
- Secretary's Update / Department Update
- > Review and Approval of Statewide Long Range Transportation Plan
- Review of Public Comments from the September CTP Workshops
- Update on Enhanced CTP Project Prioritization Process
- Discussion on Draft FY21 FY26 CTP
- Public Comment

Department Update



DelDOT Highlights

Excellence in Transportation

Every Trip. Every Mode. Every Dollar. Everyone.

Every Trip

• We strive to make every trip taken in Delaware safe, reliable and convenient for people and commerce.

Every Mode

• We provide safe choices for travelers in Delaware to access roads, rails, buses, airways, waterways, bike trails, and walking paths.

Every Dollar

• We seek the best value for every dollar spent for the benefit of all.

Everyone

• We engage and communicate with our customers and employees openly and respectfully as we deliver our services.

DelDOT Highlights

- U.S. 301 Opening All Electronic Tolling
- N.E. Front Street Completed
- Little Heaven Completed
- Georgetown to Lewes Trail Opening
- Wilmington Transit Center Groundbreaking
- Lewes Transit Center Opening
- Electric Fixed Route Buses (20)
- Propane Paratransit Buses









DelDOT Highlights

- Bond Rating Upgrade to Aa1 and Reaffirmed AA+
- Transportation Infrastructure Investment Fund (TIIF)
- Keep DE Litter Free
 - Work a Day Earn a Pay Pilot
- Advancement in the DelDOT APP
 - DART Paratransit App
 - DART Pass Mobile Ticketing
- DMV Online Services
- Community Outreach Events
- Project Search
- STEM Events Employee Recruitment





DelDOT's FY21 Initiatives

- Deliver a \$4 Billion Capital Program Over 7 Years
- Creation of Cooperative Automated Transportation Section
 - Deployment of Autonomous Shuttles
- Mobile ID Available
- Launching ebidding on DelDOT Contracts
- Expanding DMV Self-Service Kiosks
 - REAL ID Outreach
- Strategic Highway Safety Implementation
- Continue efforts with Pedestrian Safety Council
- Public Outreach for the I-95 Viaduct Project
 - Increasing Transit Services in New Castle County
- Continue Employee Retention and Salary Equity



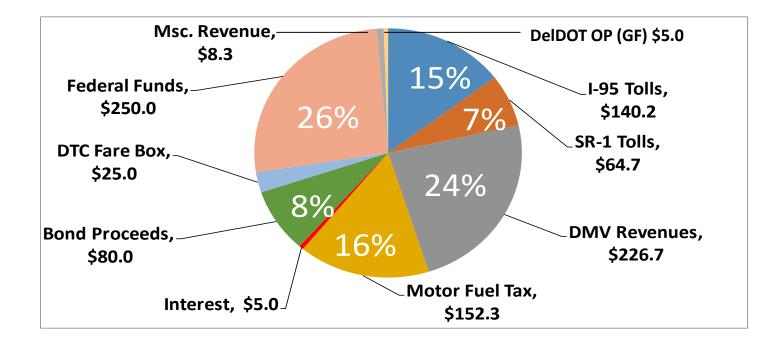


DelDOT's Legislative Agenda

- Establish a Transportation Utility Rate
- Renewable Energy Accommodations
- Utility Coordination Working Group Recommendations
- Human Trafficking Compliance
- Dealership Accountability
- Commercial Learner's Permit
- Expanded Expiration Date of ID Cards

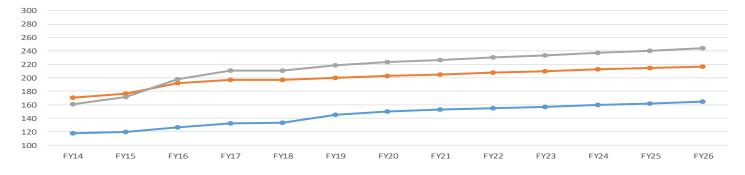
Proposed FY21 Budget

FY2021 – Sources of Funds – \$957.2M (in millions)



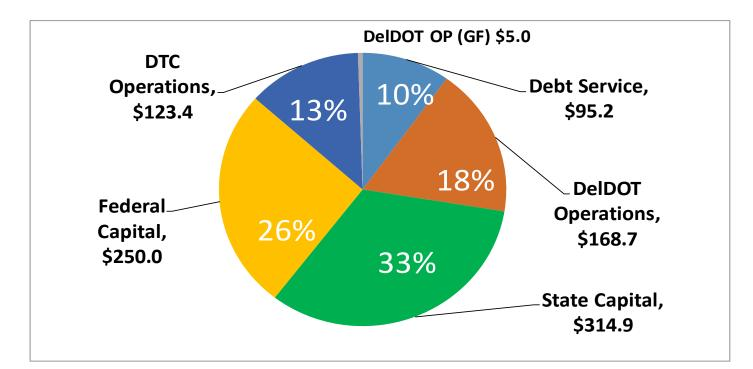
Trust Fund Revenues

_						Unaudited	FORECASTED - SEPTEMBER 2019 DEFAC							
Revenues	FY14	FY15	FY16	FY17	FY18	FY19	FY20	FY21	FY22	FY23	FY24	FY25	FY26	
Motor Fuel Tax	116.9	119.6	126.5	132.1	132.9	144.7	150.0	152.3	154.6	156.9	159.3	161.7	164.1	
Toll Roads	170.0	176.1	192.3	197.4	197.1	199.8	202.5	204.9	207.4	209.8	212.2	214.6	217	
DMV Revenues	160.3	171.0	198.1	211.0	211.1	218.8	223.4	226.7	230.1	233.4	236.9	240.3	243.9	
	447.2	466.7	516.9	540.5	541.1	563.3	575.9	583.9	592.1	600.1	608.4	616.6	625.0	



Motor fuel Tax DMV Revenues Toll Roads

FY2021 – Uses of Funds – \$957.2M (in millions)



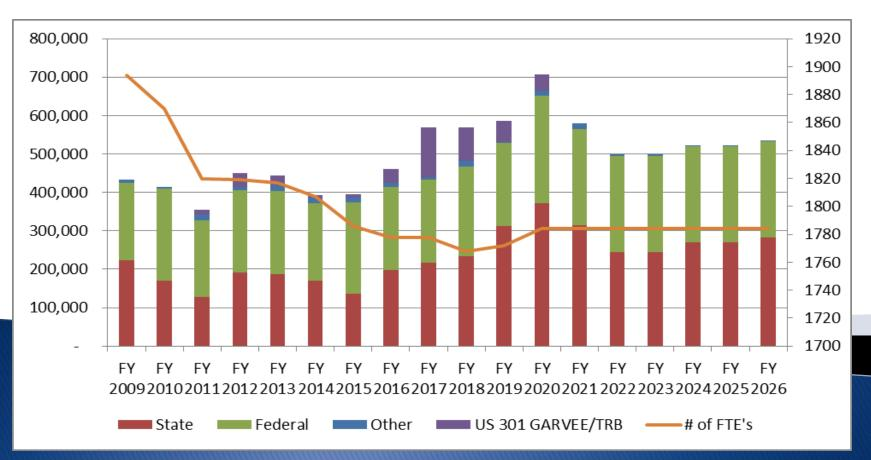
DelDOT's FY21 Budget Highlights

- Establishment of Cooperative Automated Transportation Section
- Additional SEPTA Train Service
- Expansion of New Castle County Weekend & Holiday Bus Service
- Expansion of Eastern Sussex County Bus Service
- REAL ID Compliance Outreach
- Continued Investment in State of Good Repair
- Investment in Highway and Pedestrian Safety
- Rehabilitation of I-95





Capital Program and Personnel



I-95 Rehabilitation Project



PURPOSE AND NEED

- Maintain and preserve the I-95 Corridor in a state of good repair
- Ensure a 30 year service life extension to avoid more costly and traffic disrupting repairs
- Enhance safety along the I-95 Corridor
- Improve roadway efficiency to lessen traffic congestion
- Implement improvements in the City of Wilmington
 - Cooperative discussions are ongoing to determine the best path forward







PROJECT OVERVIEW

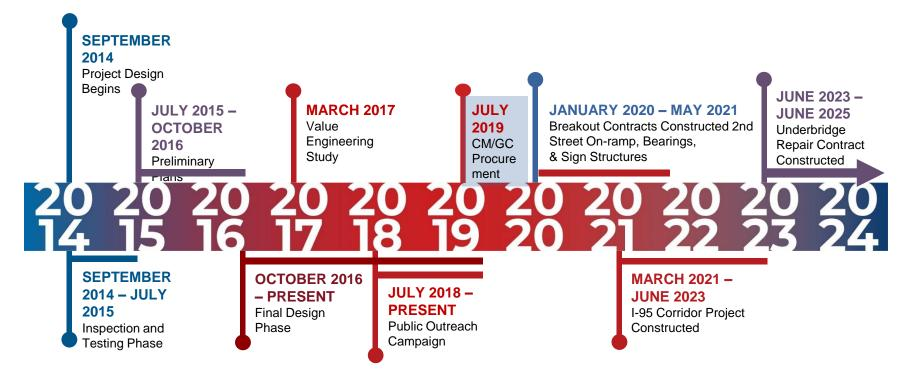
- Extends from I-495 / I-95 split to US 202 (Concord Pike)
- Rehabilitation of 19 bridges
- Rehabilitation of over 3 miles of pavement
- Reconstruction of 11 exit / entrance ramps
- Elimination of S. Jackson Street ramp to I-95 SB
 - New 2nd Street on-ramp to I-95 SB
- Multiple construction contracts will be let by DelDOT!





Project timeline







Long Range Transportation Plan



INTRODUCTION

WHY DO WE NEED A LONG RANGE PLAN?

- Federal Requirement Statewide Planning
- COT Review & Approval
- Sets Goals and Strategies for all of DelDOT to meet the needs of transportation for the next 20 years

WHAT IT IS <u>NOT</u>:

- List of future projects
- Meant to only consider DelDOT Planning's views.

Example Recommendation: "Proposed Strategic Corridors Approach"

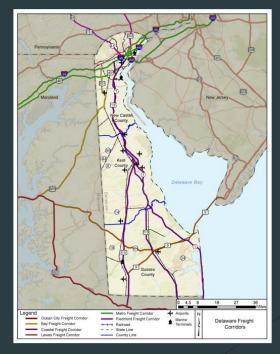
Assess Potential Designations:

- 1) Preserve & Maintain
- 2) Multimodal Upgrades
- 3) Capacity Improvements

Potential Framework:

 1) Overall Statewide Guidance.
 2) Local Recommendations Based on Public Input, Conditions & Data. Example of Corridor Identification and Prioritization

- High Level Analysis of Strategic Corridors
- Utilization of Existing Data
- Identified Advantages, Limitations and Constraints






Example Recommendation: "Role of Technology"

Transformational Technologies:

- 1) Connected Vehicles
- 2) Automated Vehicles
- 3) Emerging Fuels
- 4) Shared Mobility

Agency Responses: Learn & Invest




Example Recommendation: "Transportation Investment Districts"

TID's:

- 1) Master Planning
- 2) Multimodal Transportation
- 3) Programmed Investments
- 4) Public / Private Partnership

More Information:

https://deldot.gov/Programs/transportation-im districts/index.shtml?dc=resources



Updated on the Enhanced Project Prioritization Criteria

• DelDOT CTP web site

•Presentation to the MPOs

•CTP Public Hearing

New Castle County – September 16, 2019
Kent County – September 23, 2019
Sussex County – September 25, 2019

•General Comments

Moving the right direction
More weights to more populated areas
Many changes

oProposed Project Prioritization Criteria Application

oPilot Testing with Old vs New scores

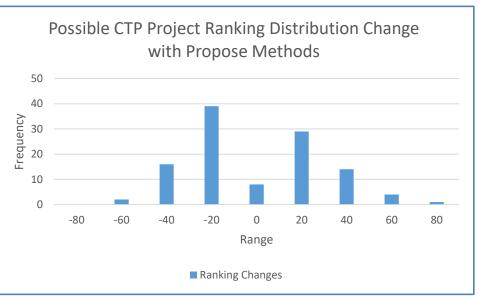
							0 3	l) (â	
Criteria		Altern	atives Hold 'Control' key while hovering over se	gments to to	node.	Add Column			
${\mathbb T}$ Filtered by weightings of: 2	019 New Proposed Criteria	🕂 Comp	aring with: Criteria of DE COT Criteria				Set As Current		
Name	Value	Change	Name	Value					
	0 0.25 0.5 0.75	-		Q	0.25	0,5	0.75	_1	
Safety	35 %	°à +3	US 13, US 40 to Memorial Drive Pedestrian Improvements						
System Operating Eff	. 19.1 % 📲	° a	Elkton Road, MD State Line to Casho Mill Road	0.695					
Multi-Modal Mobility/	11.85 %	+27	S. College Ave. Gateway						
Revenue Generation	13.11 %	-3	US 40 Salem Church Road to Walther Road	0.670					
		+4	US 40 and SR7 Intersection Improvements						
Impact on the Public/		° 🛍 +25	Wilmington Initiatives, King and Orange Streets, MLK to 13th street						
Environmental Impa	6.6 %	→ +3	US 9 Widening (Ward Ave. to Old Vine Blvd.)						
State and Local Prior	6.06 %	°à +11	SR 9, New Castle Ave, Landers Lane to A Street, Planning Study	0.624					
System Preservation	0 %	-3	SR 299, SR1 to Catherine Street	0.623					
-		-2	US 113 and US 9 Grade Separated Intersection	0.613					
		+11	US113 at SR18/SR404 (Georgetown) Grade Seperated Intersection	0.601					
		-7	US 9, Kings Highway, Dartmouth Dr to Freeman Highway	0.600					
		+61	SR 4, Christina Parkway from SR 2, Elkton Road to SR 896, South Col	0.595					
		+9	SR 2 and Red Mill Road Intersection Improvement	0.587					
		+54	HSIP NCC, SR 273, Appleby Road and Airport Road Intersection Imp	0.572					
		+49	Wilmington Initiatives -Walnut Street, MLK to 16th Street	0.567					
		-3	SR 896 Widening, US 40 to I-95	0.566					
		+40	N15, Boyds Corner Road, Cedar Lane Road to US 13	0.565					
		-1	US 113 Widening, Dagsboro Road to Hardscrabble Road	0.562					
		-9	US 40, Pulaski Highway / SR 72, Wrangle Hill Road (Includes Del Law	0.555					
		-8	Camden Bypass, North Steer Extended to SR10	0.550					
		-19	Camden Bypass, South Street to Rising Sun Road	0.550					

General Summary

- Average Score: .43 (Old) vs .46 (New)
- Highest Score: .71 (Old) vs .78 (New)
- Lowest Score: .11 (Old) vs .13 (New)
- Most (approx. 67%) projects moved within 20 places
- 8 projects with no changes
- 1 project moves up 61 place

General Observation

- Crash Index has the biggest impact.
- Social and Health Related Elements
- Economic Impact
- o TMC Data



OProposed Project Prioritization Criteria Timeline

COT Endorsement Fall 2019
 Public Comment Fall/Winter 2019
 COT Approval Spring 2020

○FY 21-26 CTP

Spring/Summer 2019 application of new project prioritization criteria
 COT releases draft FY 21 -26 CTP Fall 2019
 FY 21 – 26 CTP Public Comment in Fall/Winter of 2019
 COT Approval Spring 2020

○FY 23–28 CTP

Spring/Summer 2021 application of new project prioritization criteria
 COT releases draft FY 23 -28 CTP
 FY 23 – 28 CTP Public Comment in Fall/Winter of 2021
 COT Approval Spring 2022

Proposed CTP Timelines

	2019		2020				2021				2022				2023	
	July	Oct.	Jan.	April	July	Oct.	Jan.	April	July	Oct.	Jan.	April	July	Oct.	Jan.	April
Proposed New CTP Criteria																
Continuous Development of CTP Criteria (GIS, Travel Demand Models, etc.)																
Proposed FY 21 - 26 CTP																
Proposed FY 23 - 28 CTP																
DelDOT Continuous CTP Development	DelDOT Cr and A	view Pr	Preparing Draft with MPOs and Localities			and	Hosting Public Workshops and Receiving Public Comment			and	COT Approval of CTP or CTP Release for Public Comment			COT Approval of CTP or CTP Release for Public Comment		

Continuous CTP Tools Development

• Priority Process is Core Part of **Planning's Annual Work Program**

OGeographic Information System

Data from TMC, EPA, and etc.
Data import/export, Decision Lens integration.
Higher-resolution TREDIS applications.

OTravel Demand Model

Improving Intersection level modelingHigher resolution geographic scale modeling

ODOCUMENTATION / Methods / Website Content

Draft FY21 - FY26 CTP

Draft FY21 – FY26 CTP – New Projects

New Castle

- East 7th Street
- 12 St. Connector
- S. College Ave. Gateway
- Maryland Ave. and Monroe St. (Maryland Ave./Monroe St./MLK Area)
- SR 4 and Churchmans Rd Intersection Improvement
- US 13: I-495 to PA Line

Draft FY21 – FY26 CTP – New Projects

- Kent
 - Duck Creek Parkway (Bassett St. to Main St.)
 - N. Main St. Smyrna Shoulders (Duck Creek Parkway to Glenwood Ave.)
 - Peachtree Run Rd. (Voshells Mill Rd. to Irish Hill Rd.)
 - SR 15 and SR 42 Intersection Improvements

Draft FY21 – FY26 CTP – New Projects

- Sussex
 - Beaver Dam Rd Widening (SR 1 to Dairy Farm Rd.)
 - Dewey Beach Pedestrian and ADA Improvements (Anchors Way to Bayard Ave.)
 - SR 1 Fenwick Island Sidewalk (Lighthouse Rd. to Lewes St.)
 - SR 54 Multi-modal Improvements (Blue Beard Trail to Monroe Ave.)
 - US 9 Widening (Ward Ave. to Old Vine Blvd.)

Proposed FY21 – FY26 Capital Program

- Minor changes to projects names, project scope, projects schedules and budgets
 - Adjustments to schedules based on refinement of project scope
 - Adjustments to estimates based on more detailed project information

CTP Hearings

- New Castle County
 - September 16, 2019
 - Newark Free Library, Newark
- Kent County
 - September 23, 2019
 - DelDOT Administration Building, Dover
- Sussex County
 - September 25, 2019
 - DelDOT South District Administration Building, Georgetown

CTP Next Steps

- September 6, 2019: Publish Draft FY 21–26 CTP
- September: Hold CTP Hearings

- October 7, 2019: Public Comment Period Closes
- **December:** COT Meeting to Review Hearing Comments
- February: COT Meeting to Adopt FY 21-26 CTP

Public Comment

CTP Hearing Summary

- Coordinated with the Wilmington Metropolitan Area Planning Council, Dover/ Kent Metropolitan Planning Organization, Salisbury Wicomico MPO, and Sussex County
- Highlighted New Projects Added to 6 year CTP
- Specific Project Information

CTP Hearing Summary

- \circ New Castle County September 16, 2019
 - 26 attendees
 - 5 written comments
 - 2 statements via the official transcript
- Kent County September 23, 2019
 - 7 attendees
 - 0 written comments
 - 0 statements via the official transcript
- Sussex County September 25, 2019
 - 43 attendees
 - 3 written comments
 - 6 statements via the official transcript

• New Castle County

- Request for improved bus/rail service and bus amenities forwarded to DTC
- Include multi-modal transit projects on SR7, SR299, SR896 and US40 corridor projects
- Need to address I-95 and Route 2 area for accessibility concerns
- Support and more funding for the Old Capitol Trail
- Support for I-95/SR 896 project
- Continued support for multi-modal projects to address air qualities

Support for more transportation and land use coordination

- Kent County
 - No comments received.

Sussex County

- Support for the Millsboro Bypass Project Legislative and Municipal Support for Sidewalk for Fenwick Island
- Interest in the Airport Road projects and Old Landing Entrance
- Concerns with safety at US 1 and Minos Conaway
- Concerns with safety along Minos Conaway and New Road
- Desire for intersection Improvements along Old Landing Rd.

Sussex County

Project Level Coordination

- SR 1/Cave Neck Grade Separated Interchange, SR 1/Minos Conaway Rd Grade Separated Interchange, and SR 1/SR 16 Grade Separated Interchange
- US 9 and Minos Conaway Road, New Road Nassau Road to Old Orchard Road, and SR 1/Minos Conaway Road Grade Separated Interchange
- Desire for Plantation Road Improvement to be ranked #1
- Support for more transportation and land use coordination and further discussion in CTP

CTP Path Forward

- Based on the public comment process DelDOT is not recommending any major changes to the proposed plan, however we will use the comments received in the development of the specific projects.
- Continued refinement of the spend plan based on project schedules
- Present any modifications or changes at next meeting
- o Plan Adoption by COT by March 1, 2019

Discussion

Adjourn

